



Stormwater In-Lieu Fees and Credit Banking Feasibility Study

Purpose:

Assess the feasibility and suitability of in-lieu fees and credit banking to help achieve stormwater management and Green Infrastructure improvements

- Study administered by elements
- Completed part of the CSO Long-Term Control Plan for the Albany Pool Communities

City of Watervliet

- Albany Water Board
- City of Cohoes
 Village of Green Island
- City of Rensselaer
- City of Troy
- LTCP included a requirement to consider Green Infrastructure projects and programs
- Study funded with a grant from the NYSDEC Hudson River Estuary Program

Watervliet

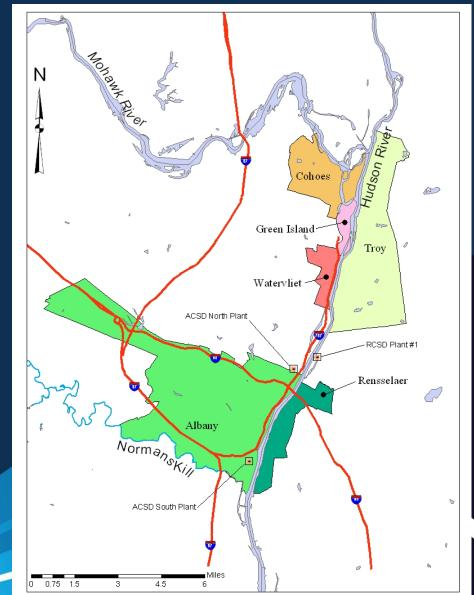
© Arcadis 2015

Troy

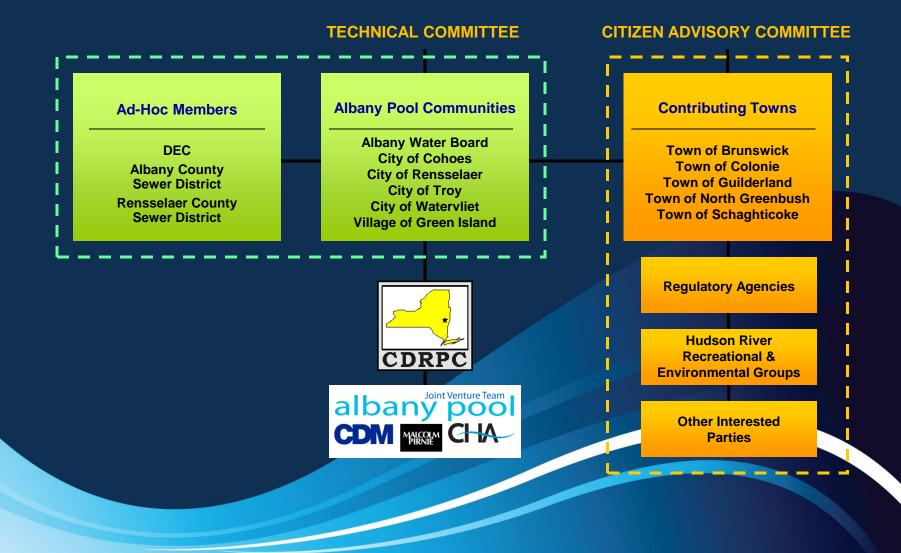
Capital District Combined Sewer Systems

• 6 communities

- City of Albany
- City of Cohoes
- Village of Green Island
- City of Rensselaer
- City of Troy
- City of Watervliet
- 92 discharge points
- 2 sewer districts (Advisory role)
 - Albany County Sewer District
 - Rensselaer County Sewer District



Project Organization Framework



Benefits of Pooled Approach

- One Long Term Control Plan
- One study to establish baseline and one program to measure success
- One party to negotiate with DEC
- Each grant dollar benefits all in the Pool
- Shared cost of maintenance and planning
 Negotiating power

Albany

Cohoes

Troy

Watervliet

Projects and Programs

Disinfection Projects
WWTP Process Improvements
BMPs and System Optimization Projects
Sewer Separation and Storage Projects
Green Infrastructure Program
Satellite Treatment and Floatables Control
Tributary Enhancements
Additional Pool-Wide Projects

\$9.66 million
\$3.62 million
\$35.26 million
\$22.9 million
\$5.08 million
\$55.87 million
\$2.13 million
\$2.01 million

Gross cost of program:\$136.5m Gross cost Pool Projects: \$102m*

Cohoes

Rensselaer

Troy

Watervliet

Albany Pool IMA

- Agreement to pay percentage shares of LTCP Project Costs, including:
 - Planning, design, procurement, permitting, administration, implementation, construction, and post-construction inspection and approval;
 - Management, operation and maintenance of completed projects;
 - Region-wide projects, such as management and development of plans and manuals.

Albany Pool IMA does not include:

- Albany and Rensselaer County Sewer District Projects; or
- Projects separately required by a Community's individual Consent Order.

Albany

Cohoes

Rensselaer

Troy

Watervliet

IMA: Allocation Formula

 Weighted 85% by CSO Flow from each Community, 15% by Population (2010 Census).

Percentage shares for each Community

- Albany 58.68%
- Troy 34.76%
- Cohoes 2.74%
- Rensselaer 2.13%
- Watervliet 1.16%
- Green Island 0.53%

Albany

Cohoes

Rensselaer

Troy

Watervliet

Green Infrastructure Planning Project: Code & Local Law Review

An in-depth look at the efforts of the

Albany Pool Communities



Definitions

• Green Infrastructure - Green infrastructure is an approach to stormwater management that protects, restores, or mimics the natural hydrologic cycle via use of natural and aesthetically pleasing green practices that promote infiltration, reuse, and uptake of stormwater that would otherwise leave the site as runoff. These practices include: porous, uncompacted surfaces such as grass, porous pavement, porous concrete, and porous pavers; bioretention areas, tree pits, tree plantings, and rain gardens; grey water cisterns, rain barrels and rooftop disconnections; green roofs, infiltration planters, vegetated swales, and other measures aimed at infiltration, reuse, and uptake of stormwater at the site of collection. These measures are further detailed, including design standards, in Chapter 5.3 of the New York State Stormwater Management Design Manual.

Communities Surveyed

Albany County Stormwater Coalition:

- Albany County
- Town of Bethlehem
- Town of Colonie
- Village of Colonie
- Town of Guilderland
- Village of Menands
- Town of New Scotland
- Village of Voorheesville
- University at Albany State University of New York

Albany Pool Communities:

- City of Troy
- City of Rensselaer

ACSWC + APC:

- City of Albany
- Village of Green Island
- City of Cohoes
- City of Watervliet

Stormwater Coalition of Albany County Green Infrastructure Model Local Law Project

Summary Report: Process, Findings, and Implementation

November 2013

Capital District Regional Planning Commission Green Infrastructure Model Local Law Project

Summary Report: Process, Findings, and Implementation



July 2016



Green Infrastructure Model Local Law Project

lice

Project Phases

- Phase 1: Scorecard completion & Consultant Team review of existing documentation
- Phase 2: Identify gaps
- Phase 3: Research other GI laws/guidelines
- Phase 4: Present model local law(s)
- Phase 5: Conduct follow-up survey

GI Local Laws – Project Team

- Barton & Loguidice, DPC
- Harris Beach, PLLC
- Ryan Biggs | Clark Davis Engineering & Surveying, P.C.
- O'Brien & Gere, Inc.



GI Scorecard

Consultant Team Review

- B&L and Harris Beach researched existing codes, guidance, plans, and other documents (including those in progress) These included:
 - Stormwater Management Codes
 - Zoning Codes
 - Storm Sewer Codes
 - Comprehensive Plans
 - Local Waterfront Revitalization Program Plans
 - Other supporting documents

Local Law Survey - Scorecard

- CDRPC revised the Albany County Stormwater Coalition scorecard for use or this project
- Purpose was to evaluate existing municipal zoning ordinances, comprehensive plans, review procedures, and local laws against recognized green infrastructure practices
- Resulted in an overall "Green Score"
- In addition to overall scores, the total score was broken out into sub-categories for:
 - Reduction of Impervious Cover
 - Preservation of Natural Areas and Conservation Design
 - Design Elements for Stormwater Management
 - Promotion of Efficient, Compact Development Patterns and Infill

For ____

(Name of Municipality)

Category I: Reduction of Impervious Cover										
Street width and length	Yes	No	Score	Local Law ID reference: code name/section/page #	Clarification / notes					
 What is the minimum pavement width allowed for streets in low density residential developments that have less than 500 daily trips, average daily trips (ADT)? 										
If your answer is between 18-22 feet, give yourself 1 point.										
2. At higher densities are parking lanes allowed to also serve as traffic lanes (i.e., queuing streets)?										
If your answer is YES, give yourself 1 point.										
 Do street standards promote the most efficient street layouts that reduce overall street length? (e.g. a grid plan) 										
If your answer is YES, give yourself 1 point.										
Right-of-Way Width			•							
4. What is the minimum right of way (ROW) width for a residential street?										
If your answer is less than 55 feet, give yourself 1 point.										
5. Does the code allow utilities to be placed under the paved section of the ROW?										
If your answer is YES, give yourself 1 point.										
Cul-de-Sacs										
6. What is the minimum radius allowed for cul-de-sacs?										
If your answer is less than 35 feet, give yourself 1 point.										
If your answer is between 35 feet to 45 feet, give yourself .5 point.										
7. Can a landscaped island be created within the cul-de-sac?										
If your answer is YES, give yourself 1 point.										
8. Are alternative turnarounds such as "hammerheads" allowed on short streets in low density residential developments?										
If your answer is YES, give yourself 1 point.										
Page 1 Subtotal										

1 Martin new Albany Pool Communities GI Scorecard_Questions_15.03.30

Scorecard Page 1 of 12

Green Infrastructure Model Local Law Project

17

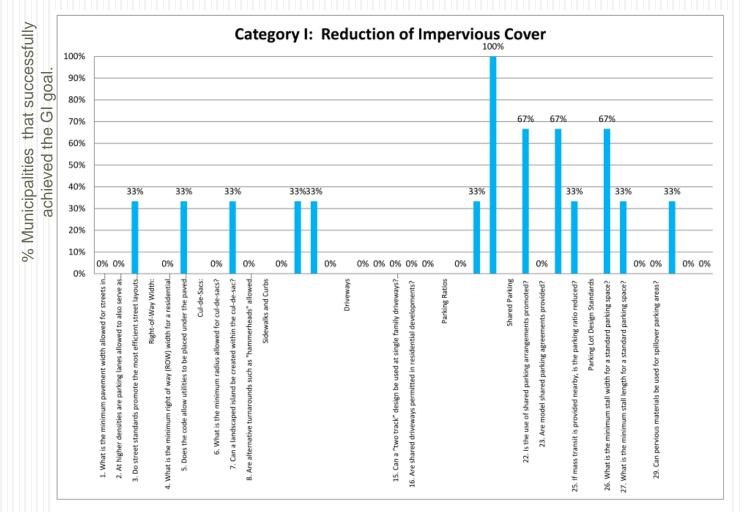


Gap Selection

Scorecard Analysis and Gap Selection

- Consultant Team checked, and corrected if necessary, the math on scorecard subtotals
- Consultant Team listed all scorecard questions that received a score of "0" from one or both municipalities, and grouped them according to similarity.
- These groupings were provided to CDRPC for review and comment, leading to modifications in groupings.
- The twelve groupings were provided to each community for priority ranking

Sampling of Actual Results



Green Infrastructure Model Local Law Project

Cat 1 Gaps_Reduction of Imp Cover_Cities.xlsx

20

Ranking Spreadsheet

- The 4 scorecard categories contained multiple subcategories (topics)
- Within topics, scorecard questions were grouped according to likeness
- Groupings (gaps) were determined to be best addressed by law OR guideline
- 12 gaps were identified, of which 8 were to be selected
- Communities were asked to rank gaps according to priority
- Average ranking became final ranking

Ranking Spreadsheet

				Minimum Scorecard Items to Address	Ranking				
_		Gap 1	Code	13. What is the minimum driveway width specified in the municipality?					
Nei		Gap I	Code	17. Are driveways allowed to be sloped to drain to yard areas instead of the street?					
Driveways Driveways United Parking Driveways United Parking Design United Parking Lot Design	Driveways			14. Can pervious materials be used for single family home driveway (e.g., grass, gravel, porous pavers, etc.)?					
	Gap 2	Guideline	15. Can a "two track" design be used at single family driveways? (grass in between)						
2				16. Are shared driveways permitted in residential developments?					
Ê		Gap 3	Code	23. Are parking ratios reduced if shared parking arrangements are in place?					
-	Shared Parking	Gab 2	code	24. If mass transit is provided nearby, is the parking ratio reduced?					
5 Shared Park	Shareu Farking	Gap 4	Guildeline	21. Is the use of shared parking arrangements permitted?					
Ę		Gap 4	Gundenne	22. Are model shared parking agreements provided? (i.e. plowing and maintenance)					
ed				18. What is the minimum parking ratio for a professional office building (per 1,000 ft2 of gross floor area)?					
ä		Gap 5	Code	19. What is the minimum required parking ratio for shopping centers (per 1,000 ft2 gross floor area)?					
2	Parking Lot			27. Are at least 30% of the spaces at larger commercial parking lots required to have smaller dimensions for compact	aintenance) (per 1,000 ft2 of gross floor area)? r 1,000 ft2 gross floor area)? red to have smaller dimensions for compact n landscaped areas or setbacks allowed? diment control law that requires avoidance ling of hills and ridges? dible soils through a steep slope, grading, or rass swales in lieu of gutters?				
680	Design			28. Can pervious materials be used for spillover parking areas?					
Ē		Gap 6	Guideline	29. Is a minimum percentage of a parking lot required to be landscaped?					
				30. Is the use of bioretention areas and other stormwater practices within landscaped areas or setbacks allowed?					
*				34. Does the municipality have a steep slope, grading, or erosion and sediment control law that requires avoidance					
ě – –				of development on steep slope areas and minimizes grading and flattening of hills and ridges?					
ati sig				or acception of steep stope dreas and minimizes grading and nationing or mission mages:					
tegory 2: Preservation natural features and conservation design	Locating Sites in	_							
tion at a	Less Sensitive		Code						
2: P I fe Ivai				35. Does the municipality require avoidance and protection of highly erodible soils through a steep slope, grading, or					
A La				erosion and sediment control law?					
Category natur conse									
ē									
				62. Are curb and gutters required for most residential street sections?					
- Ē		Gap 8	Code						
t nus		ach a							
Des Drn Den	Open Channels			63. Does your ordinance encourage the use of dry swales, biofilters, or grass swales in lieu of gutters?					
en St. 3:	and Rooftop								
2 9 g	Runoff								
Ma teg	Kunon	Gap 9	Guildeline	65. Do current grading or drainage requirements allow for temporary ponding of stormwater on front yards or					
a e									
Category 3: Design Elements for Stormwate Management				rooftops?					
E 19				74. Does your ordinance establish minimum lot coverage within infill areas to increase density?					
otio pact	Density	Gap 10	Code	A, bees your orannance establish minimum for coverage within minimareas, to increase delisity?					
	Incentives	Gap 11	Guideline	75. Does your ordinance permit accessory dweilling units within infill areas to increase density?					
sgory 4: Promotion efficient, compact elopment patterns and infill		00011	duidenne						
N III III IIII				76. Do local stormwater management regulations provide a requirement that reduces on-site management					
e la companya de la compa	Infill	Gap 12	Code	requirements for projects that decrease total imperviousness on previously developed sites?					
e d at				78. Does your ordinance differentiate between previously undisturbed, adaptive reuse, and infill sites?					
802									

Selected Gaps, in order of ranking

- Of the 12 options, the following 8 were ranked highest, by average, and renamed as listed below:
 - Gap 1: Infill (specifically requested that the language require small sites to adhere to GI principles)
 - Gap 2: Locating Sites in Less Sensitive Areas
 - Gap 3: Parking Lot Design (porous, landscaping, GI)
 - Gap 4: Density (Accessory Dwelling Units in infill areas)
 - Gap 5: Parking Lot Design (parking ratios and compact cars)
 - Gap 6: Open Channels and Rooftop Runoff (alternatives to gutters and grey infrastructure)
 - Gap 7: Parking Lot Design (shared parking)
 - Gap 8: Density (minimum lot coverage requirements)



Research of GI local laws/documents

Gap Research

• The Consultant Team researched relevant guidance, laws, and design standards throughout the Country, as well as to document those learned or developed through industry experience

Research Resources

- Codes Developed through Albany County Stormwater Coalition GI project
- Follow-up survey results from APC communities who participated in the Albany County Stormwater Coalition GI project
- City of Chicago, IL "Green Alleys" and Stormwater/GI Code
- Maryland:
 - "Models and Guidelines for Infill Development":
- EPA:
 - "Smart Growth And Economic Success: Investing In Infill Development"
 - "Attracting Infill Development In Distressed Communities: 30 Strategies"
- Georgia (Department of Community Affairs): "Infill Development Program"
- Nashville, TN: Low Impact Development GI Design Sheets and Infill GI and Stormwater requirements
- City of Portland, OR: Accessory Dwelling Unit Standards
- Washington State Municipal Research and Services Center
 - Accessory Dwelling Unit guidance
- City of Seattle, WA: Accessory Dwelling Unit standards
- Pima County, AZ: Guest House Code
- Alexandra, VA: "Del Ray Parking Study" Sample Shared Parking Agreement
- Utica, NY: Long Term Control Plan
- NewYork, NY: GI Language (Construction Code, Zoning, GI Program)
- City of Philadelphia Stormwater Management Guidance Manual, Version 3.0, Dated July 2015
- Buffalo Sewer Authority Stormwater Program



Present model laws/guidelines

Code/Guideline Reviews

- B&L prepared draft language for each of the eight gaps
- Draft gap language was distributed to the CDRPC and the Project Team for review and comment
- Draft gap language was then distributed to Communities for review and comment
- B&L met one-on-one with Communities to discuss GI wishlist and expected project outcome
- Comments were addressed as appropriate by B&L

Drafting of Laws

- After addressing the comments, Consultant Team organized much of the language to ensure a flexible "tiered" approach
- Included separating the various requirements identified in each local law into one of three categories based on level of progressiveness in the industry and other local governments
 - Minimum Action Level
 - Best Management Action Level
 - Model Community Action Level

Drafting of Laws

- Several numbers (dimensions, ratios, percentages, etc) within the local law language are bolded
 - Indicates that the number represents a progressive standard
 - Can be modified to best suit Communities
- Local law language represents a collection of codes that can be pulled from as deemed applicable, or used as a whole
- Sections can be relaxed or made more stringent, and not all sections are necessary to use if not pertinent
- Each section represents a stand-alone suggested practice/language, and Communities can decide which to implement

Implementation

- Communities were encouraged to take the language back to their governing boards for review and consideration
- A decision matrix was provided to solicit feedback as to whether they intend to adopt the local law/guidance language

Gap I Parking Let Design Yest No Maybe Guidelin						Start when? Previous (ment	•					-										
														Imp	plement:	ution Status				Impleme	ntation 5	Haccesse	& Strat	egiex			
CITY OF WATERVLIET		Minimum A	ction Level				lest Managem-	ent Action La	vel			Model Com	munity Action	a Level		No A	ction Level	Implementation Status		•		Implemen	ation Success	es & Strategi	ies		
Gap 1 Parking Let Design Yes No	Maybe G	convert to aideline(x) Start w	hen? Previo	s Comments	Yes No	Maybe Guidel	rt to Start ine(x) when	a	Previous Comments	Yes N	No Maybe	Convert t Guideline	o (x) Start when	17 Previous (Comments	Previo	us Comments										
EXAMPLE x						x					x					to include language on provided here is insig review of our plana	process of updating our codes shared parking, yet language third and necessitates further d updates. Current code is f parking ratios, so no change anguage prosented in this o strongly considered.	Complete, with exceptions as noted.	thorough	review of vacant	abandoned par -in and feasibilinge is attached within the do- mine, on a cas- on of this devis	reels available lity yet signifi 4. Reducing n watowa core. e-by-case basi ce. Attached a	for shared use	as needed. The the implement reet parking w , we are under r needs can be meeting minut	is additional i ntation schedu ras met with fi rgoing additio e met via the s tes. All other	n owners and resi effort, and coord ule and required i friction by some b onal strategic mee shared parking or measures were in	Insting between
1.0 Purpose and Objectives																the zoning while these developed. Watervliet	was in the process of updating model local laws were being was able to use some of the and apply it to their zoning	g Did not use wording in new Zoning Ordinance									
2.0 Parking Ratios.		1.0 Purj Objectiv	pose and ves													the zoning while these developed. Watervliet	was in the process of updating model local laws were being was able to use some of the and apply it to their zoning	g Did not use wording in new Zoning Ordinance									
2.1 Determination of Required Off-Street Parking.				_												the zoning while these developed. Watervliet language from this a	was in the process of updating model local laws were being was able to use some of the and apply it to their zoning	⁸ Did not use exact wording but used some concepts that fit the city's needs.	Similar	concepts used	n the city's zo	ning were lin	king wat capa	city, # of emp	playees, floor	r area to # of spa	ices needed.
Schedule A Required Off Street Parking Spaces		2.0 Parking Ratios.														the zoning while these developed. Watervliet language from this a	was in the process of updating model local laws were being was able to use some of the ind apply it to their zoning	Did not use exact wording but used some concepts that fit the city's needs.	The city used these ratios as a starting point but ended up conforming them to better fit the city's structure.								
Notes to Schedule A:			8													the zoning while these developed. Watervliet	was in the process of updating model local laws were being was able to use some of the ind apply it to their zoning	g Did not use									
2.2 Shared Parking.		2.1 Dete	rminatio	n of												the zoning while these developed. Watervliet	was in the process of updating model local laws were being was able to use some of the and apply it to their zoning	⁸ Did not use exact wording but used some concepts that fit the city's needs.		A Version (f the Written	Binding agro	ement was use	rd along with	added verbi	iage from the cit	,
2.3 Maximum Off- Street Parking.		Required Off-Street Parking.														the zoning while these developed. Watervliet	was in the process of updating model local laws were being was able to use some of the and apply it to their zoning	⁸ 2.3 (a) was used and city's own similar version with respect to credit for bicycle parking	2.3 (a) was	used as written	by this analys	is. Also adde Parking is	l was encoura centives used	gement to use in new Zonin	ed green prac 18-	ctices in place of	12.3 (a). Bicycl
2.4 Proximity to Mass Transit.	ļ															the zoning while these developed. Watervliet	was in the process of updating model local laws were being was able to use some of the and apply it to their zoning	8 Did Not Use									
2.5 Credits for On- Street Parking. 2.8 Reduction of Minimum Off-Street Parking for Cortain Residential Uxes.							ne con		ording but that fit the s.	5	Simil	ar con	cepts u	ısed in	the ci	ty's zoning	were linking	g seat capacity,	# of en	ıployee	s, floor	area	to # of	spaces	s need	ed.	
2.7 Land Banked Parking.	x	x																			• •						\mathbb{L}
3.0 Parking Lot Design.	x	x				Did not use exact wording but used some concepts that fit the city's needs.				The city used these ratios as a starting point but ended up conforming them to better fit the city's structure.																	
3.1 Bicycle Parking. X Schedale B Required Bicycle Parking	x						Did	not use	2																		ing let
4.0 Landscaping.					╎╵┡											developed. Watervliet language from this a	was able to use some of the and apply it to their zoning	incorporate any other aspects.					,				

Green Infrastructure Toolkit

City of Albany

City of Cohoes

City of Rensselaer

City of Watervliet

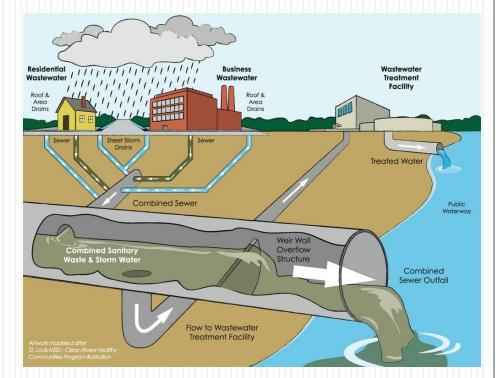


City of Troy

Village of Green Island

Mission Statement

- To provide customizable green alternatives to traditional stormwater management on small sites to promote:
 - greener landscapes
 - reduction of heat island effect
 - removal of stormwater pollutants
 - reduction in the incidences of combined sewer overflows



Use and Objectives

- This Toolkit is intended for use on non-residential projects that disturb less than or equal to 1 acre.
- The New York State Department of Environmental Conservation (NYSDEC) and the local Municipal Separate Storm Sewer (MS4) requirements apply to projects that disturb more than 1 acre. <u>http://www.dec.ny.gov/chemical/43150.html</u>
- This Toolkit is intended to supplement the NYSDEC Stormwater Management Design Manual (Design Manual). Practices and definitions included in the Design Manual are acceptable for use on some smaller sites. <u>http://www.dec.ny.gov/chemical/29072.html</u>
- Some of the Design Manual requirements have been relaxed or modified to make green infrastructure (GI) practices easier to adopt for small and challenging sites, particularly urban redevelopment projects.

Use and Objectives

- The Albany Pool Communities (APC) are comprised of five Cities and one Village, each with their own local land use codes. This GI Toolkit is intended to serve as an aid to wider adoption of GI Infrastructure, but local requirements will continue to remain in effect.
- As a parallel project to this GIToolkit, the Capital District Regional Planning Commission and Barton & Loguidice have reviewed the APC local laws and guidance documents in an effort to promote green infrastructure. This project included:
 - Research of best practices used in other communities.
 - Identified gaps in the local laws and guidelines.
 - Drafted a model local law for consideration by the Albany Pool Communities
- The City of Albany adopted a Unified Sustainable Development Ordinance (USDO) in May 2017. Of note, this ordinance requires:
 - Projects that disturb more than ¹/₄ acre must comply with the NYSDEC Design Manual.
 - Post development peak runoff must not exceed the existing peak runoff for the10 year storm event.
 - Properties ¹/₄ acre or smaller must either; detain the first 1 inch of rainfall and direct 100% of the rooftop and 75% of surface stormwater flows to a tree well, drainage swale, raingarden, or underground cistern; or install a green or blue roof.

Green Infrastructure Toolkit

GI Practices

- Impervious Area Reduction Practices:
 - Tree Planting
 - Disconnect Impervious Areas
 - Green Roofs
 - Porous Pavement

Infiltration Only Practices

- Infiltration Basin
- Infiltration Trenches
- Infiltration Chambers and Drywells
- Shallow Soil System

Vegetated Swale

- Infiltration or Flow Through Practices
 - Porous Pavement
 - Vegetated Swale
 - Bioretention Practices
 - Rain Gardens
 - Stormwater Planters
 - Bioretention Areas
 - Rainwater Harvesting
 - Rain Barrels and Cisterns
 - Flow Through Only Practices
 Dry Swale

Design Manual

- Only Applies to sites 1 acre or less.
- Applies to both new and redevelopment sites.
- Focuses on reduction of the runoff volume (RRv). The RRv calculation is simplified to 1" of rain times the directly connected impervious areas of the site.
- Establishes a hierarchy for GI practice selection:
 - Reduce Impervious areas.
 - Use infiltration practices where feasible.
 - Use Flow through practices only where infiltration is not feasible.
- RRv requirements can be met by reducing the existing impervious area by 15%.
- Increases impervious area reduction credit for tree planting from 100 ft² to 150 ft².
- GReduces pretreatment requirements.

Design Manual

- Reduces separation distance to groundwater from 3' to 2'.
- Reduces minimum infiltration rate required for infiltration practices from 0.5"/hour to 0.2"/hour.
- Increases maximum time to drain practices to 3 days.
- Increases allowed ponding depth for bioretention areas from 6" to 1'.
- Requires flow through practices to slowly release the RRv over 72 hours if possible.
- Reduces minimum orifice size to $\frac{1}{2}$ " diameter when using underdrains to allow for slower release rates.
- Allows infiltration to area of shallow permeable soils, including engineered fill soils.
- Relaxes requirements for disconnected runoff.

Runoff Reduction Sizing

- *Water Quality Volume (WQv)* is the volume of runoff from the site that must be captured and treated to reduce downstream pollution from stormwater.
- The rainfall used to calculate the WQV is based on the 90%, 24 hour rainfall event (only 10% of rainfall events exceed this value).
- *Runoff Reduction Volume (RRv)* is the portion of the WQv treated by GI practices. The RRv is calculated as follows:

RRv = 1 "/12 x Aic

Where:

RRv = is the stormwater volume to be managed through GI.

Aic = Area of directly connected impervious cover (new and/or redeveloped) in square feet.

Runoff of 1" is divided by (12"/1 ft) to obtain the volume in cubic feet.

Practice Selection Flow Chart Let's get started.....

- Plan to reduce area of roofs, parking lots and other impervious surfaces.
- Maintain grass areas, buffers, sensitive resources.
- See <u>Planning Tips.</u>
- Determine the Runoff Reduction Volume (RRv) for the site.
- The RRv is the amount of stormwater to be collected and managed through green infrastructure practices to reduce pollution and downstream impacts.
- Check Soils. If Hydraulic Soil Group (HSG) A or B then maximize use of infiltration practices.
- HSG C or D soils may not be suitable for infiltration. See <u>Soils and Infiltration</u> <u>Testing</u>.
- Apply other GI practices to manage the remaining RRv after applying infiltration practices have been utilized to the maximum extent feasible.

 $\underline{2}$

Impervious Area Reduction

• Reducing the area of impervious cover directly reduces both the volume of runoff and the peak discharge from the site for all storm events.

For the purposes of this Tool Kit, a project that reduces the impervious cover area by 15% from existing conditions has satisfied the RRv Requirements.

Green Roofs in the Capital Region

Doane Stuart School, Troy, NY

- 22,000ft² multi-use green roof system
- Project design and construction funded through a \$1.4 million EFC GIGP grant
- Stormwater runoff reduction of 50%-90%
- <u>http://www.doanestuart.org/</u> <u>academics/green-roof-2/</u>

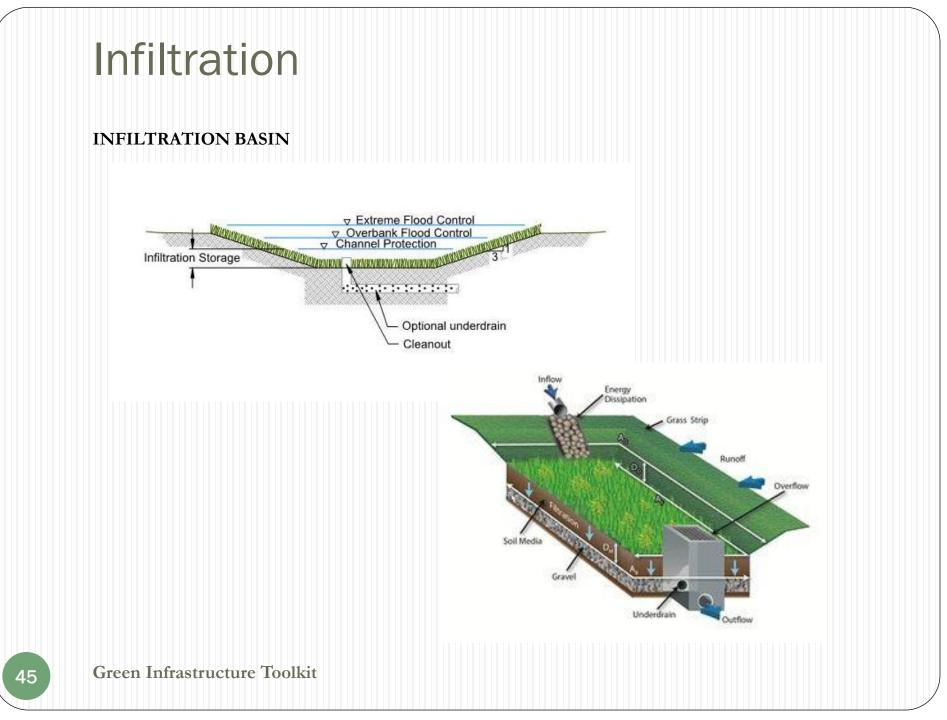


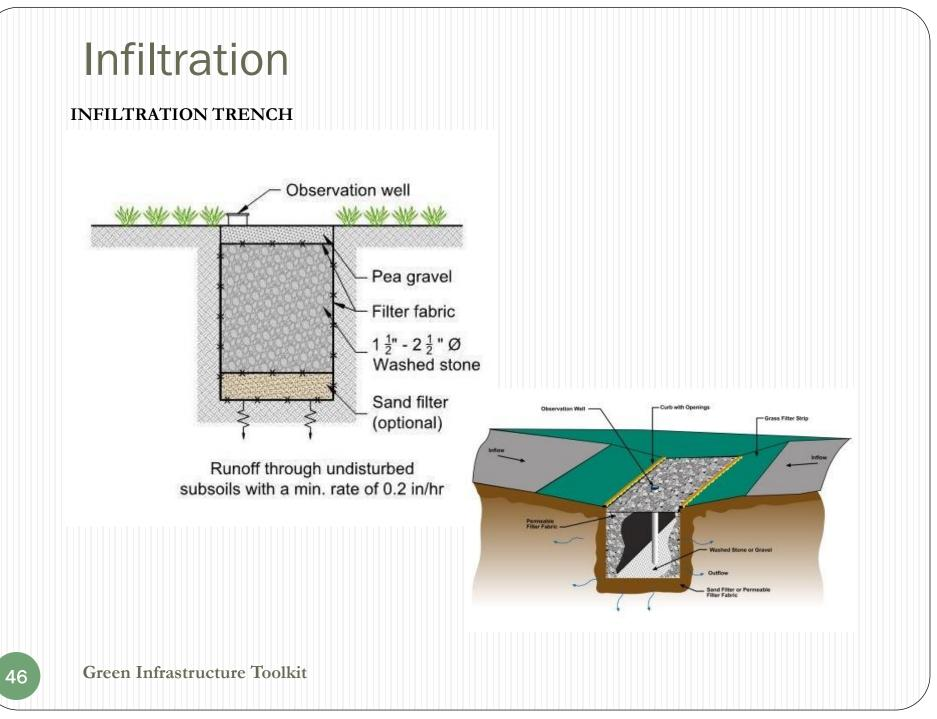
Infiltration Practices

- In addition to these practices, there are a number of GI practices can be designed as either infiltration systems or flow through systems with underdrains. Use the infiltration type systems whenever possible:
 - Porous Pavement with infiltration
 - Bioretention Area with infiltration
 - Stormwater Planter with infiltration
- Underdrains from Flow Through GI practices can be directed to infiltration practices.
- Design guidance:
 - All infiltration practices require suitable soils with a minimum infiltration rate of 0.2"/hour. (reduced from Design Manual minimum of 0.5"/hour).

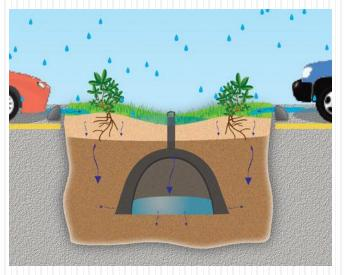
Refer to Soils and Infiltration Testing.

- Maintain a minimum of 2' separation to groundwater or bedrock. May not be permitted or greater separation distance may be required for "hot spots", over aquifers, or as required by local requirements.
- Keep infiltration practices 10' away horizontally from buildings and foundations and 100' from onsite wells. The separation distance to buildings can be reduced
 Green With careful design to prevent water from entering basement areas.

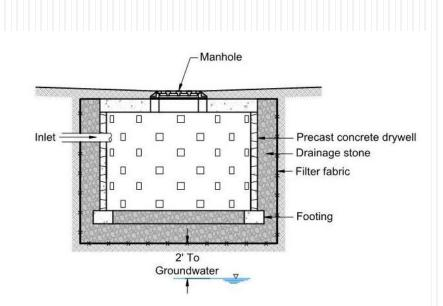




Infiltration Chambers & Drywells







Drywell

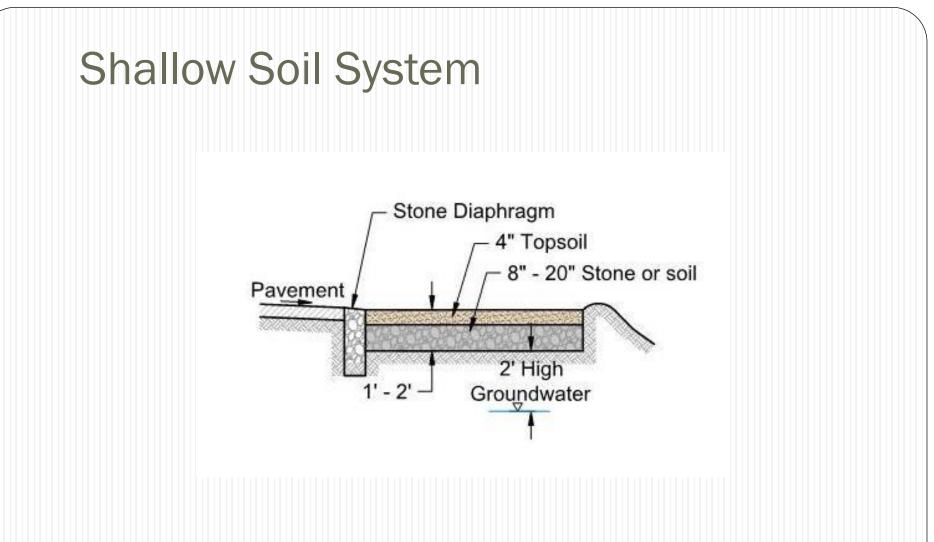
Storm Chambers

Green Infrastructure Toolkit

Infiltration Practices

• Shallow Soil System

- Stormwater from small impervious areas can be directed to a shallow soil system.
- A shallow soil system consists of a 1' to 2' layer of soil, either native or imported fill. (This is a variance from the Design Manual which does not allow infiltration in fill).
- Existing disturbed soils should be restored (see Design Manual, 5.1.6).
- The upper 4" layer is topsoil to support turf. The soil below can be native permeable soils or imported fill.
- The shallow soil system is designed to store the RRv within the void spaces in the 1' to 2' depth of soil. Porosities will vary from 0.2 for topsoil to 0.4 for drainage stone.
- Underdrains and/or surface overflows will be needed where the underlying soils are poor (< 0.2"/hour infiltration).




Hansen Overflow Abatement Project, City of Albany, NY

Project Included:

- Modifications to existing stormwater conveyance.
- Utilization of existing underground detention system.
- New constructed wetland for stormwater management.
- New underground infiltration gallery.

Collectively, these practices provide for the storage of over a million gallons.



Green Infrastructure Toolkit

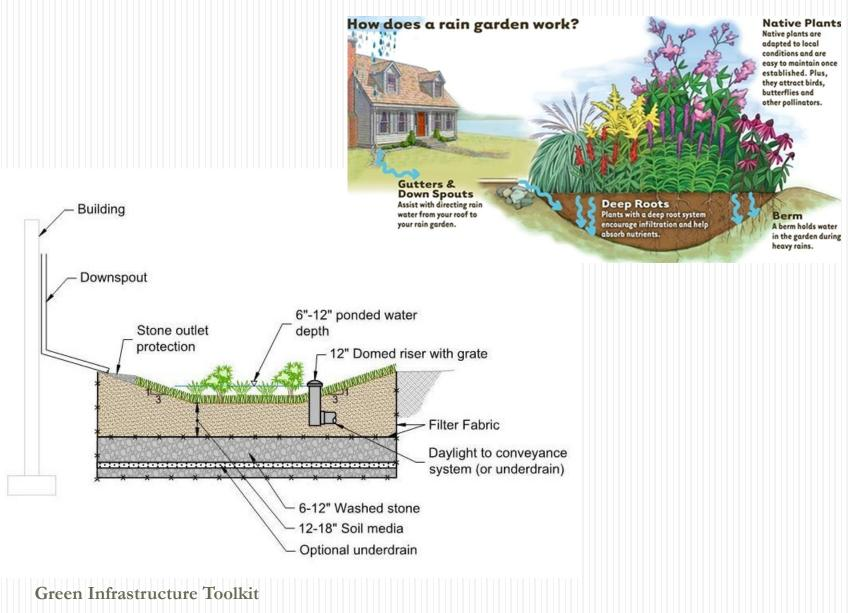
Bioretention Practices

- Overview
 - Selected plants & soils used to retain and treat stormwater.
 - Can be infiltration type (preferred) or flow through type.
 - The Design Manual describes bioretention areas, rain gardens and stormwater planters. These are all bioretention practices. The terminology may vary between references.
- Where to use
 - Use for roof runoff, paved plazas or sidewalk areas, parking lot medians and along drives.
- Bioretention Infiltration Type
 - Use as first choice if soils are suitable (infiltration rate > 0.2 inches/hour).
 - Keep infiltration practices 10' away horizontally from buildings and foundations. The separation distance to buildings can be reduced with careful design to prevent water from entering basement areas.

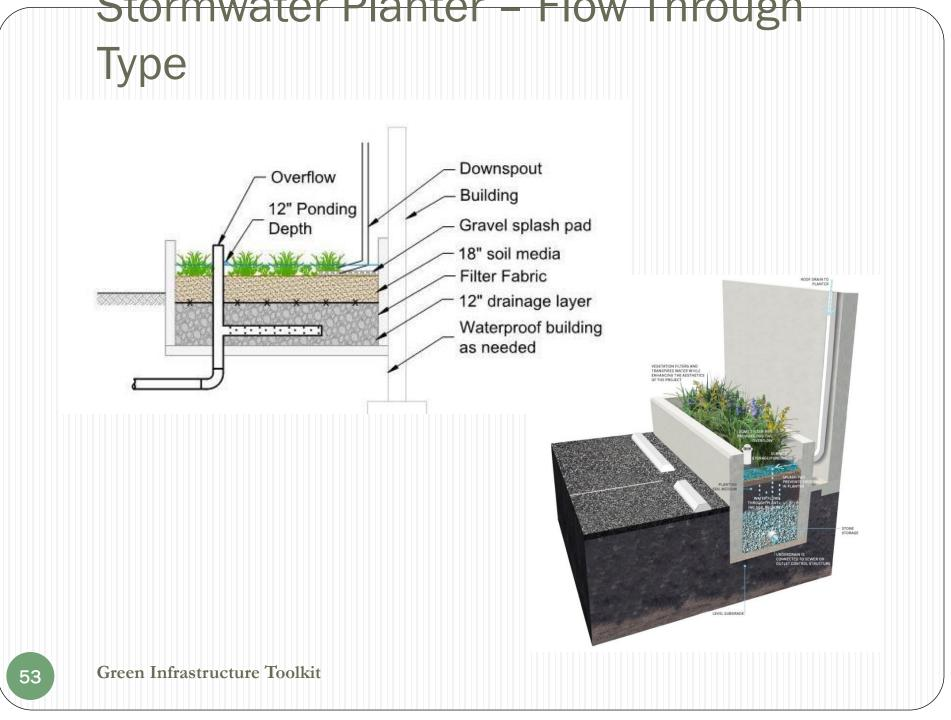
Bioretention - Flow Through Type

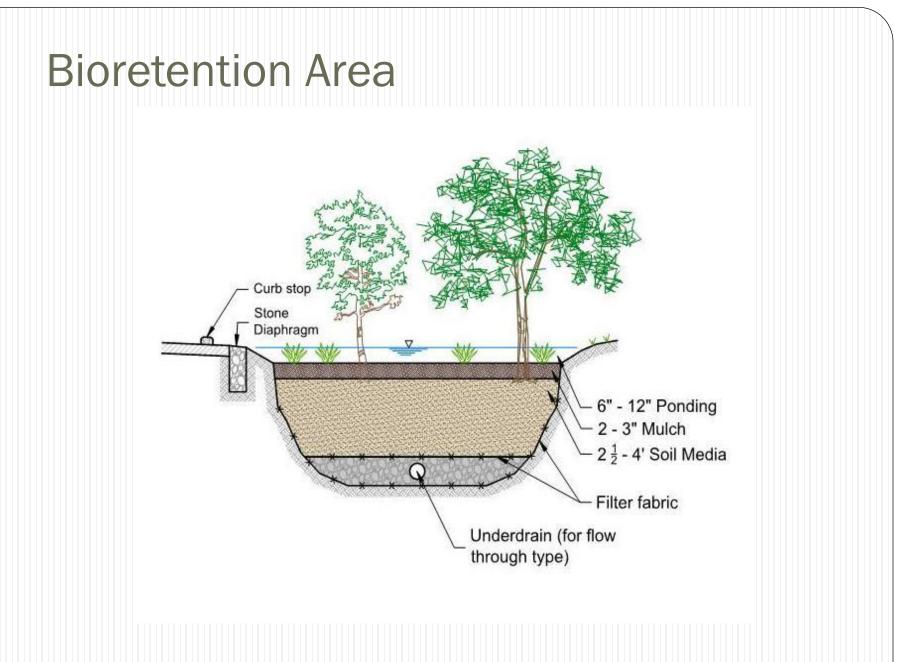
- Requires underdrain with discharge to storm system or separate infiltration practice.
- Provides water quality treatment, temporary storage of the RRv and some Green Infrastructure Toolkit reduction in peak runoff when the release rates are controlled.

Rain Gardens



52






Bioretention Area



City of Pittsfield, Ma.





Green Infrastructure Toolkit

Through

Bioretention Area - Flow Through

Area of practice is sized to store the RRv as ponding above soil media

Required Area, A = (RRv)/dp

Average height water above bed, havg = dp/2

Hydraulic gradient, i=(ds+havg)/ds

Flow through filter, Q = (k)(i)(A)

Time to Drain, t = RRv/Q

Item	Input	Units	Notes
Runoff Reduction Volume, RRv	1000	ft ³	
Depth of Ponding, dp	1	ft	Maximum 1'
Required Area, A =	1000	ft ²	
Depth Soil Media, ds	2.5	ft	Typically 2.5'-4'
Soil Permeability, k	0.5	ft/day	Typically 0.5 to 2 ft/day
Avg. height water above bed, havg	.5	ft	
Hydraulic gradient, i	1.2		
Flow through Practice, Q	600	ft³/day	
Time to Drain, t	1.67	days	Maximum 3 days

Green Infrastructure Toolkit


Capital Roots Cistern

Capital Roots in Troy, NY has an insulated cistern that holds 5,200 gallons of stormwater, collected from the rooftop. The water is used year round for flushing toilets and landscaping and has resulted in a 50% reduction in water needs at the facility.

An aerator prevents the cistern from freezing and automatic valve, with a backflow preventer, ensures that there is a backup municipal water supply on hand in the event of the system runs dry or there is a power outage. After several months of use, the system is reportedly working well with only a few small modifications. Small particles of organic material do collect in the rainwater creating a tan, greyish color.

There was some alarm about the color of water in the toilets, as folks unfamiliar with the rainwater system believed something was amiss with the water supply. Although the discoloration from organic material in the harvested rainwater is normal, the project manager thought this could easily be rectified by posting a sign and switching out the system filter to a smaller micron rating. Only rarely has the cistern ever filled beyond capacity. An overflow is built in and this drains to a bioretention practice.

For more information go to: http://www.capitalroots.org/





In order to lessen our impact on the environment water utilized in the restroom, excluding sink water, comes from collected rainwater from the tank outside. Please excuse its varying hues.

> Thanks, Capital Roots

57

Practices

• The release rate is calculated as follows:

Q=V/T

Where:

Q = release rate flow in cfs

V = Volume stored in practice (RRv)

T = release time. Target = 3 days.

 Using an orifice for outlet control, the release rate or orifice flow is calculated as follows:

$$Qf = C \times A \times \sqrt{2gh}$$

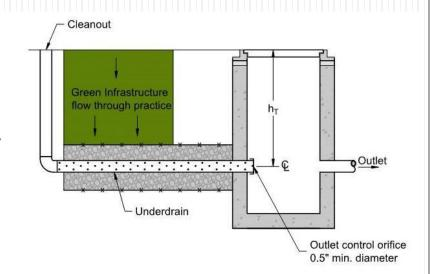
Where:

- Qf = orifice flow in cfs
- C = Orifice Coefficient, typically 0.6

 $A = area of orifice, ft^2$

 $g = acceleration constant 32.2 \text{ ft/s}^2$

- h = average head from center of orifice. = $(h_t \text{-} h_0)/2$
- $h_t = total maximum head (see sketch)$
- $H_0 =$ minimum head (when drained=0) measured from center of orifice.



Planning Guide - Gl Banking and Vacant Lots

- The APC has completed a Feasibility Study for a **Green Infrastructure Banking System**.
- Implementation of this program would provide alternatives for difficult sites that are unable to meet stormwater management requirements.
- The Albany County Land Bank Corp., and the Troy Community Land Bank, acquire vacant, abandon and tax foreclosed lots and sells them to eligible buyers.
- Vacant lots present a great opportunity to implement GI practices that can be incorporated into a GI banking program.
- From a stormwater management perspective, particularly in CSO areas, redevelopment of vacant lots should:
 - Encourage uses that maximize pervious surfaces such as pocket parks and community gardens.
 - Minimize impervious surfaces. Porous pavement options should be used where feasible for redeveloping vacant lots for parking.

Cost of Selected GI Practices

GI Practice	Range - \$/treated ft ³		
Rain Gardens	\$3-\$6		
Stormwater Planters	\$21-\$41		
Bioretention Areas	\$9-\$46		
Infiltration Trench/Drywell	\$12-\$15		
Permeable Pavers	\$109-\$164		
Rain Barrels	\$7-\$28		
Cisterns	\$14-\$26		

From: Water Environment Federation (WEF), Green Infrastructure Implementation, 2014. Costs in 2012 dollars.

Construction Considerations

- Develop and implement an erosion and sediment control plan to protect downstream properties and waterways.
- Proper construction sequencing is critical to make sure the site is stabilized prior to exposing infiltration areas to sediments that can clog these areas.
- Keep heavy equipment off of pervious areas to avoid over compaction.
- Restore Soils in pervious areas Till to 12" depth See: <u>Soils and Infiltration</u> <u>Testing.</u>

Maintenance Considerations

- General
 - Check for erosion.
 - Integrity of structures and pipes.
 - Flows maintained as intended, soil/infiltration not clogging.
- Pretreatment
 - Remove debris and accumulated sediments.
- Vegetation
 - Water & fertilizer.
 - Weed.
 - Replant as needed.
- Rain barrels and cisterns
 - Need active management to make sure vessel is emptied in advance of storm events.
- Proprietary systems
 - Generally higher maintenance.
 - May include mechanical components.
 - Consult manufacturer's O&M manuals.

Maintenance Tasks

2016 Draft

Maintenance Task	Recommended Frequency	Description	
	Semi-annually (2x/year) for	Porous pavement surfaces require vacuuming to	
Porous Pavement	concrete, asphalt and flexible	remove debris that may clog the permeable	
Vacuuming	pavement; annually in spring for	layers/voids	
	pavers	prevent infiltration.	
Porous Pavement		Power washing restores permeability and should	
	Once every three years (or as necessary)	follow porous pavement vacuuming.	
Power Washing		Porous pavers should not be power washed.	
Porous Paver Maintenance (Restoring Aggregate)	As needed when gravel infill is not within 1/2 inch of the paver surface, immediately following vacuuming	Refilling of voids between pavers with additional aggregate material to replace any material that has been lost by vacuuming and/or due to natural migration, settlement, and erosion.	
Winter Maintenance for Porous Pavements	As necessary during Winter	Porous pavement surfaces require modified plowing and salting practices during the winter months when snow is present.	
Stormwater Structure Cleaning	Semi-annually (2x/year)	Stormwater Structure Cleaning refers to removing debris or clogged materials and vacuuming the interior of the structure.	
Inlet Filter Insert Cleaning or Filter Insert Pouch Replacement	Clean Quarterly (4x/year) until it is determined a particular inlet requires less frequent cleaning; Replace annually ure Teolleit	Filter inserts need to be cleaned with an industrial vacuum to remove debris and prevent clogging.	

Reference: City of Rochester & Monroe County, GI Retrofit Manual, Barton & Loguidice, DPC,

Maintenance Costs

Maintenance Cost Estimates vary widely, and because systematic GI use is relatively new there are limited records of existing programs. Below is an estimate of maintenance costs

GI TYPE	REQUIRED MAINTENANCE	FREQUENCY	ESTIMATED
			ANNUAL COST (\$)
Porous	Vacuuming of surface	2 times per year	Avg. \$0.15 / SF
pavements	Inspection & Cleaning of drainage		
	structures		
Rain Gardens	Water & Care Establishment Weeding,	4 times per year (Spring &	Avg. \$0.30 / SF
	Pruning, Mulching Inspect & Clean	Fall critical)	
	overflow drainage		
	Remove litter, debris, sedimentation		
Bioretention	Water & Care Establishment Weeding,	3 times per year (Spring &	Avg. \$0.75 / SF
	Pruning, Mulching Inspect & Clean	Fall critical)	
	overflow drainage		
	Remove litter, debris, sedimentation Erosion		
	Control, stone apron repairs		

Reference: City of Rochester & Monroe County, GI Retrofit Manual, Barton & Loguidice, DPC, 2016 Draft

Green Infrastructure Toolkit

Local GI Projects

Stormwater Coalition of Albany County September 24, 2013 Green Infrastructure Tour 11:30am to 5:00pm

Registration and Lunch Cook Park, Village of Colonie, New York





Stormwater Coalition Green Infrastructure Local Law Advisory Committee (GILLAC) ng, registration, lunch coordi n. troub

Helping Out For The Day: Jeremy Cramer, Town of New Scotland; Melissa Ashline-Heil, City of Cohoes; Leslie Lombardo, Albany County; Maryella Davenport, City of Albany; Mike Lyons, Town of Colonie.

Introductions Green Infrastructure Explained...



Nancy Heinzen Stormwater Coalition of Albany County Program Coordinator



Welcome!

Tour Host (Registration and Lunch):

Village of Colonie, Carl Fleshman and Randy Rivera....waiting for the buses!

Daniel P. McCoy, County Executive, Albany County

Getting Around—School Buses!



Antoinette Estates





End of Tour! Cook Park

Site 1: Rain Garden (Cook Park, Village of Colonie)

Background: The purpose of the rain garden is to treat small volumes of stormwater runoff using a conditioned planting soil Background: The purpose of the rain garden is to treat small volumes of stormwater runoft using a conditioned planting soil bed and planting materials to filter runoft stored within a shallow depression. This garden receives runoft from a portion of a garden, Albany County Soil and Water Conservation District provided labor and planting material, and the Village of Colo-nie. The Stormwater Coalition of Albany County monitors rain garden performance and facilitates coordination and training as needed. This is one of eight demonstration rain garden structures function can garden systems and training and training and training and training rain garden; \$1,500 (Bobr, equipment, materials). Plant suppler: Project Natives, Fiddlenead Creek Nursey, Hedderledge, spills of plants from other rain gardens. Nutling for all eight demonstration rain gardens.





Colonie, Stormwater Program Coordinator





Presenter: Susan Lewis, Albany County Soil and Water Conservation District (right of Randy Rivera)



Site 3: Green Roof (University at Albany-SUNY, Uptown Campus, Liberty Terrace Dorm)

Background: This green root was mixalled in 2012 and was one of several natural and sustainable elements incorporated into the Liberty Ferrace project. This LEED Gold project also includes a ground source heat pump, rain gardens, daylight maximization, and the use of recycled and locally-sourced materials. The roof garden supplier was califiely 5 & L Roofing and from top to bottom the roof components include: a dimensioned and the second source and a static second and the second source dimensioned and the second source and the second source of the second source and the second source and bears and the second source the second source and the second source the second source and the second sourc Miradrain G4; .060 White EPDM; EPDM Bonding; 1/2" securock cover-board; tapered insulation; 725 TR vapor barrier; 702 Primer; 1/2" DENS deck prime; wood deck. Carlisle's pressure sensitive molded walkway pads surround the vegetated area. An authorized contractor installed the green roof.

Presenter: Diana Delp, Registered Architect, Project Manager, University at Albany-SUNY

Presenter: Peter Spoor, Construction Manager, University at Albany-SUNY (available for questions)





Tour Funding: NYSDEC Environmental Protection Fund Stormwater Implementation Grant (Round 10) Stormwater Coolition of Albany County: 112 State Street, Room 720, Albany, NY 12203. www.albanycountystormwater.org

Green Infrastructure Toolkit

65







Local GI Projects

Site 2: Porous Pavement, Downspout Disconnect, Soil Restoration, and Reduction of Impervious Cover (Antoinette Estates, Town of Colonie)

Background: As originally planned this was a 13 lot residential sub-division resulting in a total disturbance of 4.8 acres. The original Basic SWPPP (Erosion and Sediment Control Plan) included small rear lots and deed restricted areas. After construction commenced, to address changing market conditions, the developer favored larger lots. This resulted in a redesign of the site to include post construction stormwater practices.

Given site opportunities and constraints, various green infrastructure practices were proposed which met the needs of the developer and addressed the Town's interest in testing out and promoting green infrastructure. These practices included porous pave-ment for both the Town's interest in testing out and promoting green infrastructure. These practices included porous pave-ment for both the Town road and individual lot driveways, plus roof top disconnection. While porous asphalt had been used elsemen to both the rown road and mixed in the weaks, just of the busice interceral properties and a beneficial read between the provided in the second s water Inspector

While this site was primarily an example of porous pavement and downspout disconnection, two other green infrastructure practices were discussed as well, soil decompaction and the reduction of impervious area (i.e. via Town law...reduce street width).



Dan Hershberg, explaining the project. John Dzialo and Anthony Guidarelli available for

questions.

stration of the day. John is spraying about ~ 200 gallons of water onto the porous asphalt pavement.

After ~ 30 seconds, this is

what it looks like.








John Dzialo, Town of Colonie, Stormwater Program Coordinator

- 1. What our test pits showed...well drained soils, suitable for porous asphalt.
- 2. Decompact pavement sub-grade utilizing methods as described in Deep Ripping and Decompaction (April, 2008 NYSDEC) ... VERY IMPORTANT!
- 3. Maintenance agreements with homeowners-critical. They need to know how to maintain their porous asphalt driveway









Downspout Disconnection -Antoinette Estates

3

Site 4: Stream and Habitat Restoration (City of Albany Rapp Road Landfill & Albany Pine Bush Preserve)

Background: June, 2009 NYSDEC issued a permit to expand the Rapp Road landfill (23-acre overfill; 15 acre lateral landfill expansion; extend life of landfill by 7 years assuming currently approved maximum daily tipping rates). Permit requires several actions to minimize and mitigate adverse environmental impacts. One action "...the City fully imple-ment an Albany Pine Bush Ecosystem, Habitat Restoration Plan..." Restoration Plan. create "20 acres of wetlands; 3200 feet of stream, native plant nursery. Phasing: restore ~ 130 acres of Preserve lands surrounding landfill; test native plant restoration on a closed portion of landfill; restore ~ 130 acres on the closed landfill







Stream and Habitat Restoration Albany Pine Bush Preserve







Landfill Expansio



As the landfill closes, the NYSDEC Permit requires the restoration of closed portions (cap and contour with native sand and plant natives)



Green Infrastructure Toolkit

66

Additional References

General References that include extensive stormwater tools and resources:

- <u>US Environmental Protection Agency (USEPA)</u>
- <u>University of New Hampshire Stormwater Center</u>
- The Center for Watershed Protection
- Low Impact Development Center
- The Water Environment Federation
- <u>National Association of City Transportation</u> <u>Officials, Urban Street Stormwater Guide.</u>

New York State Department of Environmental Conservation (NYSDEC)

- <u>Stormwater Management Design Manual</u>
- <u>NYS Standards and Specifications for Erosion and</u> <u>Sediment Control (Blue Book)</u>
- Better Site Design

New York City

- <u>Guidelines for the Design and Construction of</u> <u>Stormwater Management Systems</u>
- <u>NYC Green Infrastructure Plan (Includes GI cost</u> <u>estimates)</u>
- <u>NYC Standards for Green Infrastructure (Includes</u> <u>CAD drawings)</u>

City of Chicago

- <u>Stormwater Management Ordinance Manual</u>
- Green Alley Handbook

City of Philadelphia

- Stormwater management Guidance Manual
- Green Street Design Manual
- <u>Green Streets Details (CAD drawings)</u>
- <u>Green Stormwater Infrastructure Standard Details</u>
 (CAD Drawings)
- <u>Green Stormwater Infrastructure Planning &</u> <u>Design Manual</u>
- <u>Green Stormwater Infrastructure Landscape Design</u> <u>Guidebook</u>

City of Portland

- Stormwater Management Manual
- Presumptive Performance Details (CAD drawings)
- Stormwater Simplified Typical Details (CAD drawings)
- Green Street Typical Details (CAD drawings)

City of Rochester and Monroe County

Green Infrastructure Retrofit Manual

Green Infrastructure Model Local Law Project

Stormwater In-Lieu Fees and Credit Banking Feasibility Study

Purpose:

Assess the feasibility and suitability of in-lieu fees and credit banking to help achieve stormwater management and Green Infrastructure improvements

Study administered by



- Completed part of the CSO Long-Term Control Plan for the Albany Pool Communities
 - Albany Water Board
- City of Watervliet

City of Cohoes

• Village of Green Island

- City of Rensselaer
- City of Troy

Cohoes

- LTCP included a requirement to consider Green Infrastructure projects and programs
- Study funded with a grant from the NYSDEC Hudson River Estuary Program

© Arcadis 2015



4

Overview of Feasibility Study Project

Task 1: Data Collection and Review

Compile background information on Albany Pool Communities stormwater programs

Task 2: Regulatory Authority and Governance

Task 3: Research ILF and Credit Banking Programs

Identify regulatory and legal factors in to be considered in developing an organizational structure that supports ILF and Banking

Compile information from other established ILF and Credit Banking programs

Task 4: ILF and Credit Banking Concept Workshop

Discuss merits, pitfalls, lessons learned and overall applicability to Albany Pool Communities

Task 5: Feasibility Assessment and Report

Cohoes

Presentation of research findings and the assessment of the feasibility for the Albany Pool Communities

© Arcadis 2015

Rensselaer

Troy

Watervliet

5

Green Island

Stormwater In-Lieu Fees How does it work?

1. Existing code requirements

< Pre-Development Conditions

Post Development Peak Flow Rates

2. Option: Pay fee instead of on-site mitigation

3. Determine fee amount

Fee per volume of detention typically based on average cost of mitigation measures

 Aggregate fees and implement alternative GI projects

Cohoes

Albany

Rensselaer

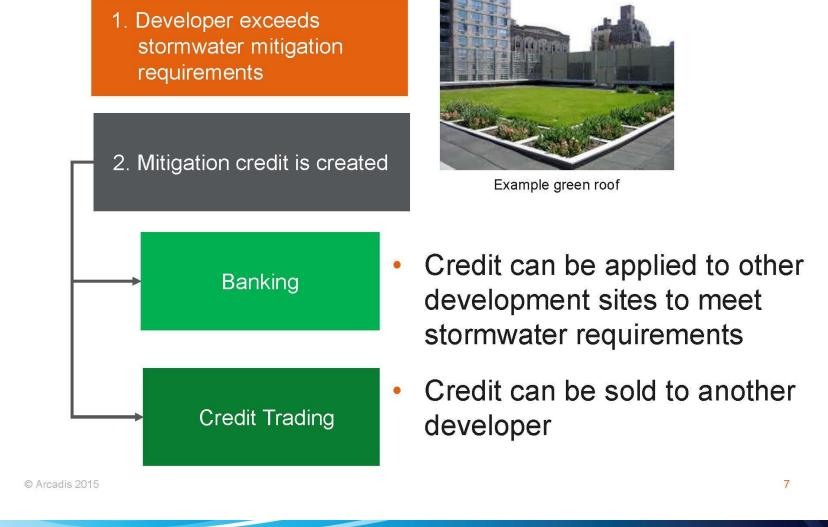
Troy

Watervliet

1

Green Island

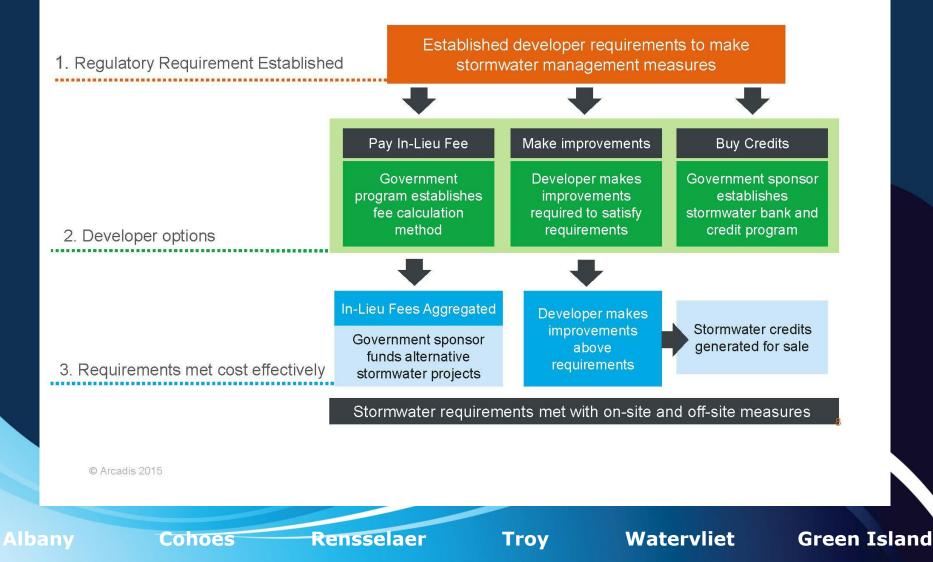
Stormwater Credit Banking and Trading How does it work?



Albany

Cohoes

How do In-Lieu Fees and Credit Banking Programs Work Together?



Research of In-Lieu Fee and Credit Banking Programs

Location	Population	Program Name	Program Type	
Aspen, CO	6,800	Fee In-Lieu Program	Stormwater ILF	
Chattanooga, TN	174,000	In-Lieu Fee and Credit Coupon Program	Both	
Park Ridge, IL	38,000	Stormwater Detention Fee Program	Stormwater ILF	
San Antonio, TX	1,437,000	Fee In-Lieu-of (FILO) Program	Stormwater ILF	
Washington, DC	7,170,000	Stormwater Retention Credit Program	Both	

There have also been many successful wetlands mitigation banking programs implemented around the country.

© Arcadis 2015

22

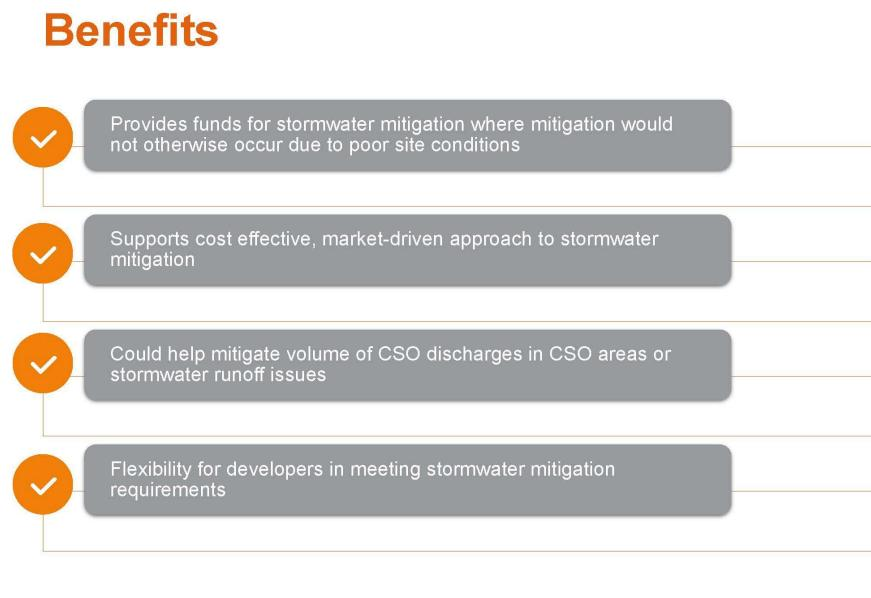
Green Island

Albany



Troy

Watervliet



Trov

Watervliet

Rensselaer

© Arcadis 2015

Cohoes

Albany



Washington D.C. Stormwater Retention Credit

Stormwater Retention Credit Program

Program Feature	Description		
In-Lieu Fee	Yes. Established in 2013		
Credit Banking / Trading	Yes		
Driver	Part of MS4 requirements		
Stormwater mitigation requirement	Developments must retain the 90 th percentile storm event (1.2 inch rainfall) onsite		
Eligibility	Disturbance of greater than 5,000 sf. 50% of requirement must be met onsite, 50% can be met offsite.		
Current Fee	\$3.58 per gallon of retention		
Current Credit Price	\$2.00 to \$2.55 per gallon		
ILF Revenues	\$134,000 (2015)		
Use of Revenues	Regional stormwater drainage projects		
Staffing	Approximately 2.5 FTEs		

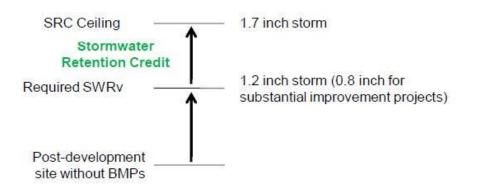
Rensselaer





Washington D.C. Stormwater Retention Credit Program

- Developers can generate Stormwater Credits for exceeding requirements
 - 1: Regulated Sites Exceeding Required Stormwater Retention Volume (SWRv) on Site



 Online marketplace for the buying and selling of stormwater credits

Troy

Rensselaer

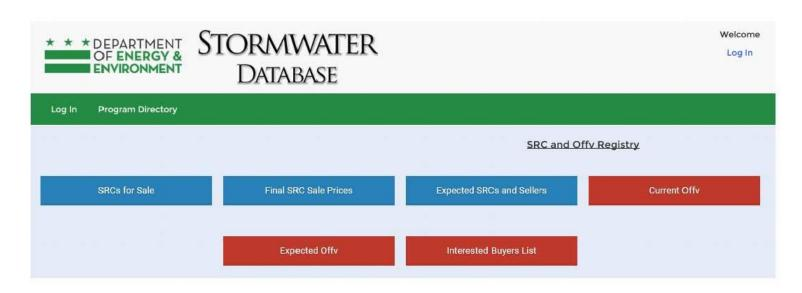
© Arcadis 2015

Cohoes

Albany

Green Island

Watervliet

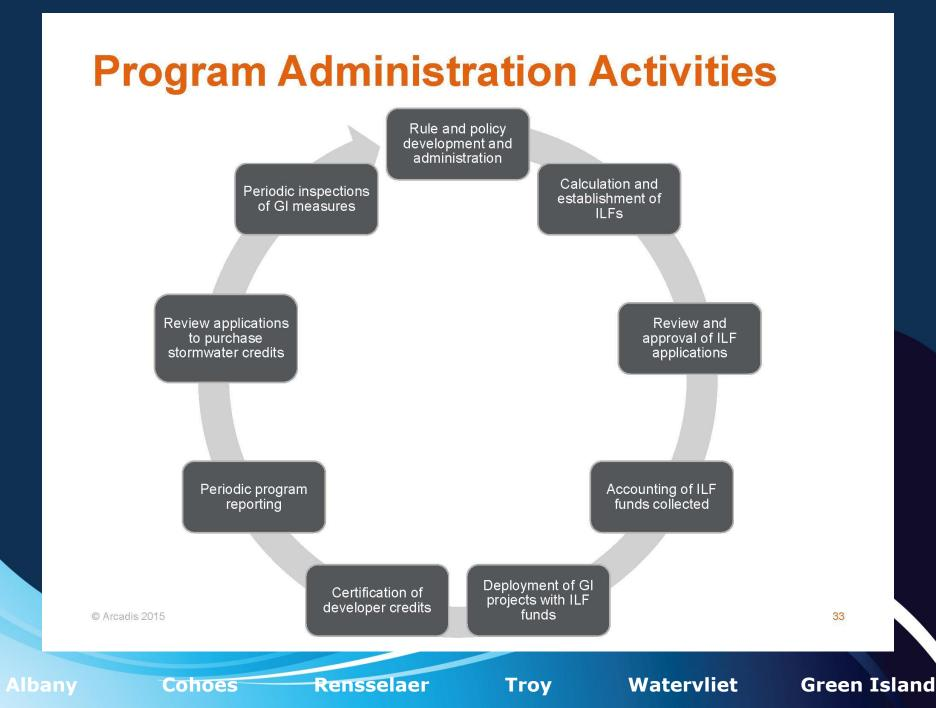


Contact name	Contact phone	Watershed where SRCs are generated	Sewershed where SRCs are generated	Asking price per SRC	Number of SRCs (tot)
Furbish Company, LLC	(443) 324-5804	Potomac	CSS	\$2.55	62,685
Greg DeHaven	(202) 477-9917	Rock Creek	CSS	\$2.00	1,104
Lano Parcel 12 LLC c/o CityInterest LLC	(202) 944-4729	Anacostia	MS4	\$2.55	58,239
Mary Harting	(202) 965-1514	Potomac	MS4	\$2.00	16,095
Matt Ritz	(202) 465-7050	Anacostia	CSS	\$2.35	24,406
Ronan Heritier	(202) 944-6196	Potomac	MS4	\$2.45	4,228
USP 700 6th Street LLC	(202) 756-3085	Anacostia	CSS	\$2.25	8,732
Totals (7 groups)					175,489

© Arcadis 2015

Cohoes

31



- SOV baseline depend on:
 - Watershed
 - Allowed reduction

Cohoes

- SOV baseline varies:
 - 0.5"-1.6"

Chattanooga Watersheds

S. Chickamauga Creek

Tennessee Rive

1.6" SOV

Albany

Rensselaer

No SOV Requirement

ĊSS

Troy

Watervliet

Chattanooga RRv Incentives

- SOV Reduction Incentives: Up to 50% reduction is available for type of redevelopment/development:
- 1) Redevelopment
- 2) Brownfield

Cohoes

- 3) High density (> 7 units/ac)
- 4) Vertical density (Floor to Area Ratio > 2)
- 5) Transit Oriented



- Mitigation Fees (ILF)
- <u>– Credit Coupons (Banking)</u>
 - Water Quality (user) Fee Discounts

Albany

Rensselaer

Troy

Watervliet

Hardship Management

Hardship

- Acceptable reasons may include:
 - <2' to limiting layer (bedrock, groundwater, etc.)</p>
 - Contaminated soils
 - Karst features
- Unacceptable hardship
 - Economic hardship
 - lack of space

Cohoes

- Self-imposed (conditions imposed solely by the site design)
- Flood Control & Water Quality still required



Albany

Rensselaer

Troy

Watervliet

Mitigation

ILF & Off-site Mitigation

 "If runoff reduction and/or pollutant removal cannot be fully accomplished on-site..., then the permittee may propose off-site mitigation and/or payment into a fund for public stormwater projects."

MS4 permit

Credit Coupons Trading

Cohoes

Competitive to ILF and Off-site Mitigation

Rensselaer

- Earn SOV credits when overdesigning
- Buy SOV credits for site hardship

Chattanooga Approach

Green Island

Watervliet

Troy

Mix & Match

Achieving SOV can be a combination of:

- Installed BMPs
- ILF (Mitigation)
- Off-Site (Mitigation)

Rensselaer

Troy

Buying Credit
 Coupons from
 Marketplace
 (Mitigation)

Cohoes



Watervliet

ILF (MS4 Permit)

- Not meeting the onsite SOV requirement
- May be assessed on new development and redevelopment
- Must be <u>at a minimum 1.5 times</u> the estimated cost of on-site runoff reduction controls
- Fees are paid into a "public stormwater project fund"

Troy

Watervliet

Chattanooga ILF

- 50% of fees due prior to the issuance of a Land Disturbing Permit
- Remaining balance due with receipt of certified and approved As-Built, prior to issuance of a CO

Rensselaer

Troy

Watervliet

Off-site Mitigation

- Permit requires 1.5 times the unmet SOV
- Must be in the same watershed as the primary development
- Applicant responsible for land acquisition, design, construction, and long-term O&M

 The City may identify priority areas
- Requires a <u>surety bond</u> in the amount of the total equivalent mitigation fee – due at issuance of LDP
- Off-site mitigation must be PERFORMED ON redevelopment or retrofit sites

Cohoes



Creating Credits (Banking)



Credit Coupons (Banking)

- Earned in CF of SOV > Baseline
- Issued as hard copy coupon
- Tracked in City database
- No expiration date
- 2.1" ceiling

Cohoes

- Installed : Earned Ratio
 - 1:1 for redevelopment & retrofit
 - Coupon CF = 100% of installed CF
 - 1.5:1 for new development
 - Coupon CF = 66% of installed CF

Albany

Rensselaer

Troy

Watervliet

Credit Coupons Usage/Trading

- Watershed Usage
 - New Development = same watershed
 - Redevelopment/Retrofit = any watershed
- Demonstration of hardship needed
- City doesn't track trades
 - Only issues and receives coupons
- City doesn't purchase/sell its coupons
- Use of credits doesn't negate flood control or water quality requirements

Rensselaer

Troy

Watervliet

SOV Sites to Date*



*As of 2016

Albany

Rensselaer

Cohoes

Troy

Watervliet

http://chattanooga.gov/waterQuality

+

220m

Chattanooga GI Virtual Story Map

A Green Infrastructure Story Map 🛛 😭 💆 🔗

🏟 esri

Tennesse



City Council Building

A green roof covers Chattanooga's City Council Building, exemplifying City leadership's commitment to green infrastructure and sustainability. Funding was provided by the U.S. Department of Energy Block Grant.





Cohoes













Watervliet





The Crash Pad Green Roof

City of Chattanooga Well Advantage Health Center

Police Station Parking Pervious Pavement

Main Terrain Art Park Southern Surgical

Green Roof by Finley Stadium atop the

Tivoli Theatre

N'8th.St

W_10th S

E 80

City Council Building

Chattanooga

Republic Parking Lot Pavers

W 14th St Esri, HERE, DeLorme, Intermap, iPC, USGS, METI/NASA, USDA, EPA

Green Island

Rensselaer

Troy

For more Information

Albany Pool Communities CSO LTCP

Martin Daley Director of Water Quality Programs Capital District Regional Planning Commission (518) 453-0850 mdaley@cdprc.org www.cdrpc.org

Green Infrastructure Tool Kit

Douglas C. Clark, P.E., LEED AP Senior Associate RYAN BIGGS | CLARK DAVIS ENGINEERING & SURVEYING, D.P.C. (518) 794-8613 ext 107 dclark@ryanbiggs.com www.clarkdavis.ocm

Green Infrastructure Code Audit

Nadine Medina, P.E., CPESC, LEED-AP Sr. Project Engineer **Barton & Loguidice, D.P.C.** (518) 218-1801 nmedina@bartonandloguidice.com www.bartonandloguidice.com

Bradley D. Grant Senior Project Manager Barton & Loguidice, D.P.C. (518) 218-1801 bgrant@bartonandloguidice.com www.bartonandloguidice.com

Albany

Cohoes

Rensselaer

Troy

Watervliet